

Е





# N Mesoscale Modeling Branch: Where We've Been and Where We're Going

Geoff DiMego geoff.dimego@noaa.gov 301-763-8000 ext7221 9 December 2003

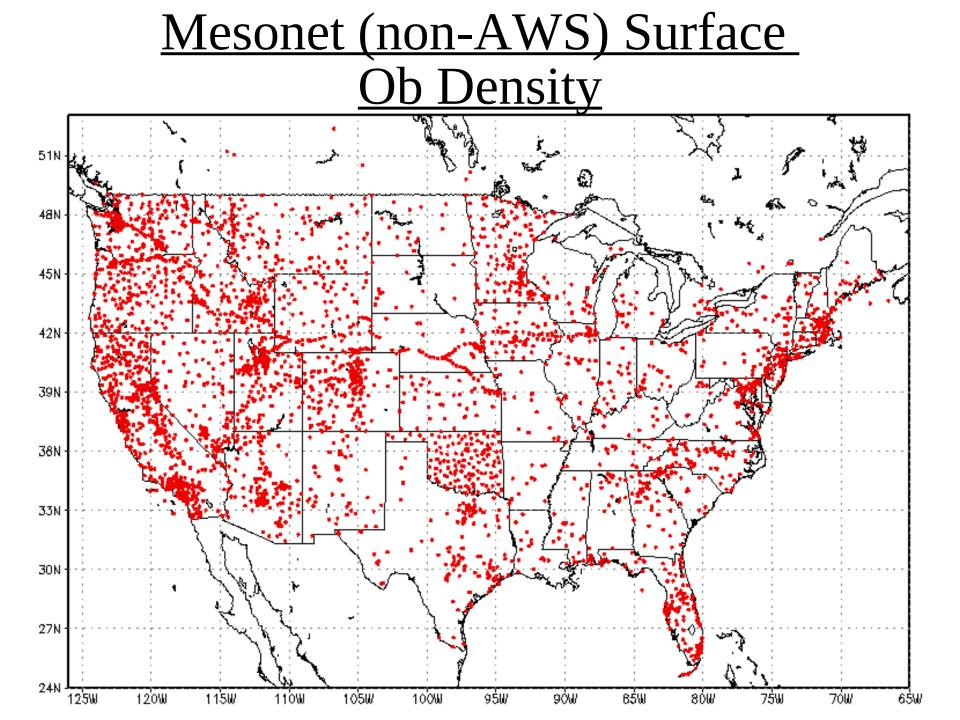
Where the Nation's climate and weather services begin

# <u>T O P I C S</u>

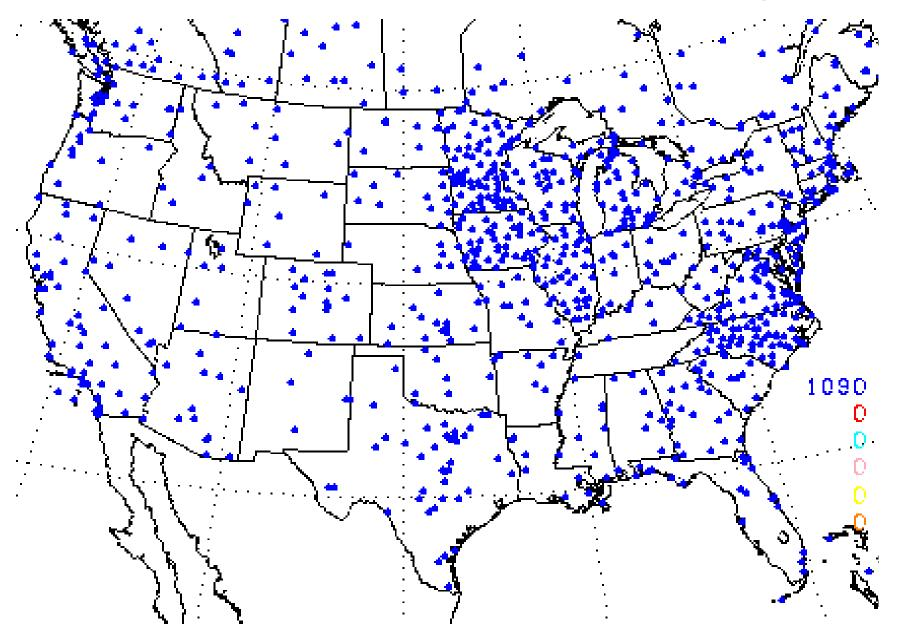
- Recent Changes in Operations
  - Observational & Modeling System
  - NMM Fire Weather / IMET Support May+Oct
  - Eta Upgrade Package July
  - SREF Upgrade September
- Development & Other Highlights
  - Air Quality Forecast System August
  - North American Regional Reanalysis Jun-Sept
- Plans for the Future [most interspersed above]
  - Downscaling: Eta Extension and Analysis-of-Record

### Observational Data Processing Implementations affecting the Eta [part of what Dennis Keyser does]

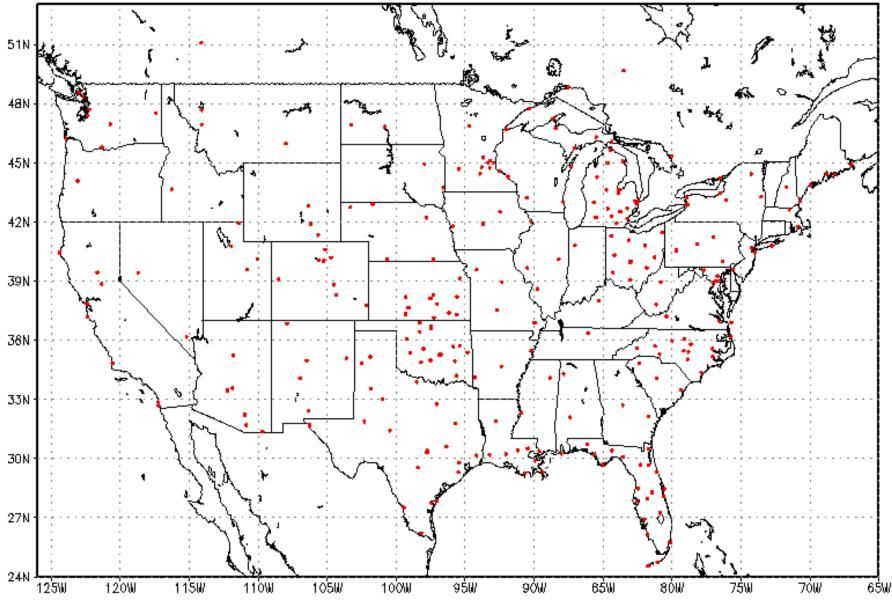
- 10/12/2002 : CRISIS Restore the ingest of NOAA-14 HIRS-2 and MSU data after NESDIS's switch NOAA-14
- 11/05/2002 : CRISIS Correct error unpacking HIRS-3, AMSU-A and AMSU-B radiances when counts >32767
- 11/20/2002 : Upgrade of aircraft duplicate checking in data dump job
- 05/06/2003 : AIRS radiance data now ingested into the NCEP BUFR data base
- 06/24/2003 : Data Restriction Phase I to isolate WMO Resolution 40 SYNOP reports & other restricted obs
- 07/07/2003 : Perform hourly dumps of GOES Single Field Of View cloud top data and Level III WSR-88D NEXRAD radial wind superobs for use in EDAS as part of Eta Spring Bundle
- 08/12/2003 : Data Restriction Phase II to strip off restricted data (i.e.Res 40 SYNOP, AMDAR and E-ADAS BUFR format ADSAR/ACARS, MDCRS ACARS & all Mesonet types), write resulting unrestricted files to /com directories for use by unregistered users
- 08/19/2003 : Data Restriction Phase III read permission on files w/ restricted obs ONLY for registered users
- 08/28/2003 : CRISIS to correct error in calculation of RAOB balloon drift time when below ground mandatory level heights were reported affected the sun angle calculation in the radiation correction step.
- 09/09/2003 : CRISIS to correct error in the report date-time calculation to allow proper use of marine data subjective quality flags
- 11/04/2003 : Unified BUFRLIB merges unique components from 3 versions (decoder, verification and ENDIANindependent versions) into fully portable version for NCEP and for WRF. Adds DOCBLOCKS and more descriptive error messages as well as many other changes to existing routines and the addition of new routines. Necessary step for ultimate use in operational data assimilation of mesonet, GPS-IPW, RASS, CAP and boundary layer wind profiler, NEXRAD Level II.5 superobs and AIRS radiances (upcoming JIF package to be submitted December 2003).



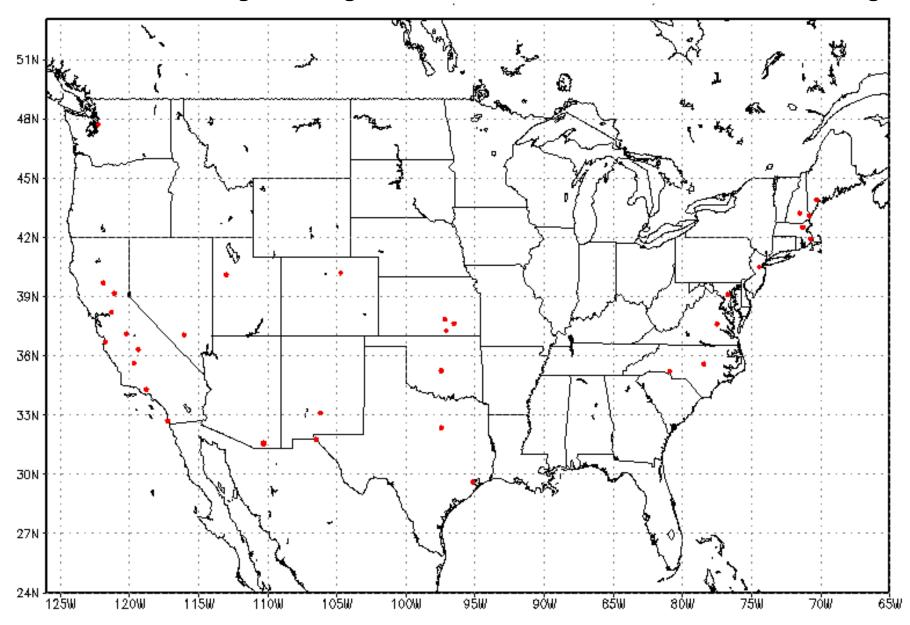
### METAR Surface Ob Density



### <u>GPS IPW (Integrated Precipitable Water)</u> <u>Ob Density</u>



### **Boundary Layer Profiler Ob Density**



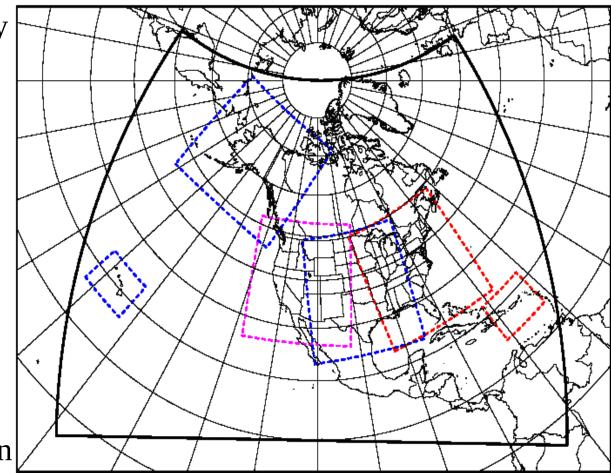
### Modeling System Implementations affecting the Eta, NMM or RUC [part of what Geoff Manikin & Eric Rogers do]

- 10/1/02 : RUC Land sfc model modified to reduce cold bias over patchy snow cover; short wave radiative tendency error corrected; precip type left unsmoothed on 40 km output grid
- 1/7/03 : Corrected error in list of Julian dates
- 5/27/03 : <u>3DVAR data assimilation replaced OI</u>
- 7/8/03 : 00 hr bufr files fixed to use 'B' analysis
- 9/24/03 : Analysis change to lower some QC thresholds for observations and to flag land stations located at model water grid points
- 10/6/03 : Corrected errors in max wind level due to cubic spline computation sensitivity in situations where model levels are very close
- 10/10/03 : Added check in boundary condition generation code in which Eta pressure level output is interpolated to RUC theta levels to prevent a denominator term from going to 0

- 11/12/02 : Fix for Stage IV precip analysis to handle duplicate multi-sensor precip estimates from River Forecast Centers
- 11/22/02 CRISIS : Turn off NOAA-16 AMSU-A radiance channels 9-11
- 5/19/03 : Implement <u>Fire Weather</u> run
- 7/8/03 : <u>Eta "SPRING" BUNDLE</u>
- 7/22/03 : Fix to code reading GOES cloud top
- 7/29/03: Eta product generator upgrade
- 9/8/03 : Eta product changes including addition of Hawaiian aviation FD wind/temps levels @ 305m, 457m, 610m, 4572m
- 9/10/03: Surface temps turned off in <u>Eta 3DVAR</u>
- 10/7/03: Mass conserving lateral boundary treatment implemented for <u>NMM nests</u>
- 10/29/03 CRISIS : Turn off NOAA-17 AMSU-A radiance channels due to degraded quality

# $\underline{H_iR_{es}W_{indow}} Fixed-Domain Nested Runs$

- R<u>outine</u> runs made at the <u>same</u> time <u>every</u> day
- 00Z : Alaska-10 & Hawaii-8
- 06Z : Western-8 & Puerto Rico-8
- 12Z : Central-8 & Hawaii-8
- 18Z : Eastern-8 & Puerto Rico-8
- This gives everyone a <u>daily</u> high resolution run when <2 hurricane runs need to be made



http://www.emc.ncep.noaa.gov/mmb/mmbpll/nestpage/A laska-10km soon to be slightly smaller 8km domain



Е





# Fire Weather / IMET Support From NCEP: Selectable Runs of Nonhydrostatic Mesoscale Model

Geoff DiMego Mesoscale Modeling Branch EMC geoff.dimego@noaa.gov 301-763-8000 ext7221 Updated 28 November 2003 Where the Nation's climate and weather services begin

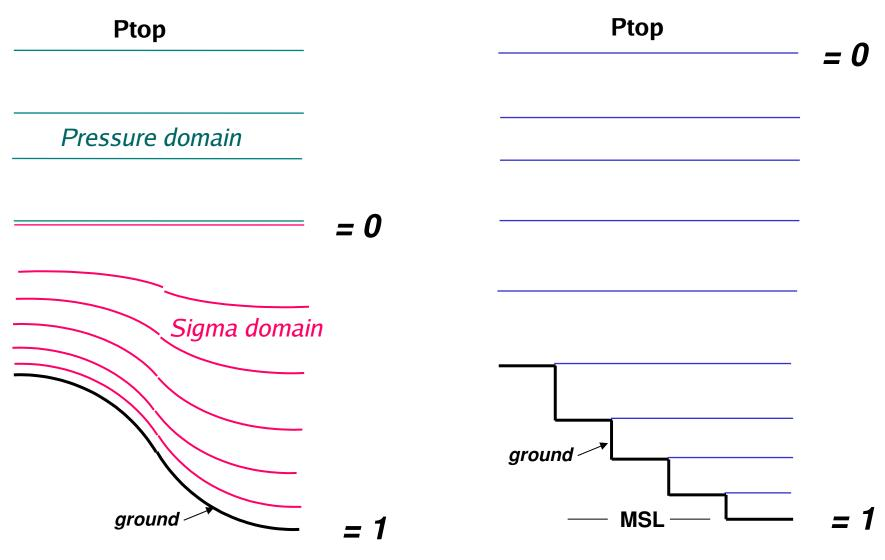
# Nonhydrostatic Mesoscale Model (NMM)

- See Janjic, Gerrity, and Nickovic, 2001 for model equations, solution techniques & other test results [MWR,Vol. 29, No. 5, 1164-1178]
- Highly refined version of nonhydrostatic option released in May 2000 upgrade to NCEP's workstation Eta
- NMM retains full hydrostatic capability
  - Incorporate nonhydrostatic effects through  $\epsilon$  where  $\epsilon$ =(1/g) dw/dt
  - Then split prognostic equations into:
    - hydrostatic parts plus
    - corrections due to vertical acceleration
  - Set  $\boldsymbol{\epsilon}$  to zero to run in hydrostatic mode

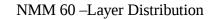
### <u>Nonhydrostatic Mesoscale Model</u> <u>Feature Comparison With Meso Eta</u>

Feature	Meso Eta Model	Nonhydrostatic Meso Model
Dynamics	Hydrostatic	Hydrostatic plus complete nonhydrostatic corrections
Horizontal grid spacing	12 km E-grid	8 km E-grid for FireWx/IMET 4 km E-grid for Homeland
Vertical coordinate	60 step-mountain eta levels	ବି <b>ଙ୍ୱୀଞ୍ଚ</b> ma-pressure hybrid levels
Terrain	Unsmoothed Silhouette with lateral boundary set to sea-level	Unsmoothed Grid-cell mean everywhere

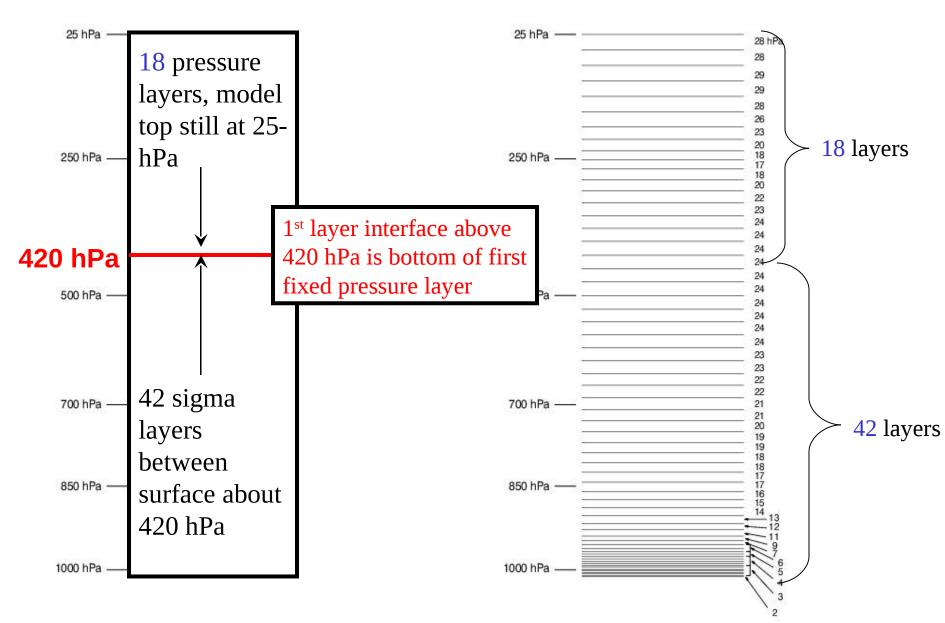
### Hybrid versus Step (Eta) Coordinates



### NMM vertical domain compared to Eta



Eta Model 60-Layer Distribution



# <u>Nonhydrostatic Mesoscale Model</u> <u>Feature Comparison With Meso Eta</u>

Feature	Meso Eta Model	Nonhydrostatic Meso Model
Dynamics	Hydrostatic	Hydrostatic PLUS full set of nonhydrostatic corrections
Horizontal Advection spatial scheme	Janjic conservative T, u, v, TKE; shape preserving for q and total condensate	Janjic conservative T, u, v; shape preserving for TKE, q, and total condensate

## <u>Nonhydrostatic Mesoscale Model</u> <u>Feature Comparison With Meso Eta</u>

Feature	Meso Eta Model	Nonhydrostatic Meso Model
Vertical Advection	Euler backward T, u, v, TKE; shape preserving conservative for q and condensate	Shape preserving conservative for all: T, u, v, TKE, q and condensate
Pressure gradient force	Forward backward	Forward backward with adjustment for sigma
Advective time scheme	Euler backward	Adams - Bashforth

### <u>Nonhydrostatic Mesoscale Model</u> <u>Damping Features Comparison With Meso Eta</u>

Damping Features	Meso Eta Model	Nonhydrostatic Meso Model
Vertical	Euler backward	Shape preserving scheme is
advection	is damping	not damping
Advective	Euler backward is	Adams - Bashforth is not
time-step	damping	damping
Divergence	Coeff = 6.5	Coeff = 15
damping	Grid-coupling=1.	Grid-coupling < 0.5
Lateral	Coeff = .25 with	Coeff = .10 with limit on
diffusion	no limit on	deformation
	deformation	

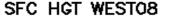
### Nonhydrostatic Mesoscale Model

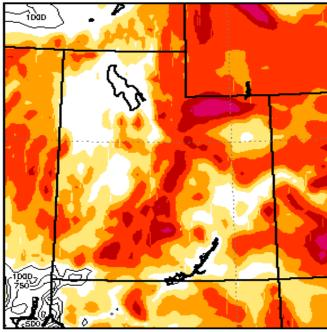
### **Physics Features** Comparison With Meso Eta

Physics Feature	Meso Eta Model	Nonhydrostatic Meso Model
Turbulent mixing	Mellor-Yamada Level 2.5 dry	Mellor-Yamada Level 2.5 including moist processes
Surface exchange	+ Paulson functions	+ Holtslag and de Bruin functions
Land-sfc	NOAH LSM	NOAH LSM
Gridscale	Ferrier	Ferrier
Convective	B-M-J	B-M-J' (minor adjustments)
Radiation	GFDL	GFDL

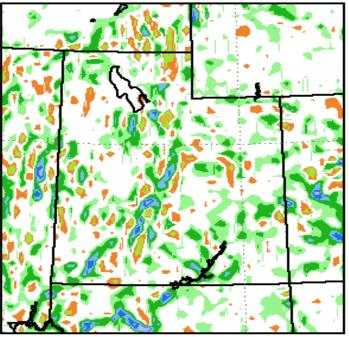
# <u>Positive Aspects of</u> <u>HiResWindow/NMM for FireWx</u>

- Higher resolution and use of sigma-pressure vertical coordinate should yield
  - Better low level winds (especially vs Eta)
  - Better low level temperatures
  - Better low level dew points
- Nonhydrostatic dynamics should yield
  - Better predictions in cases with strong vertical circulations / accelerations

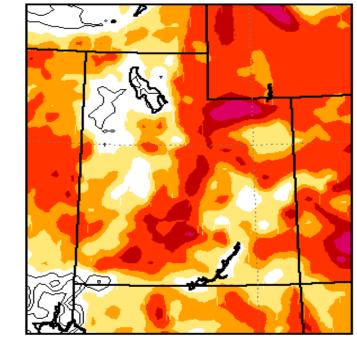




SURFACE HEIGHT WEST8-ETA12



SFC HGT ETA12



3500

3000

2500

2000

1750

1500

SURFACE HEIGHT WEST8-ETA12

500

400 300

200

100

50

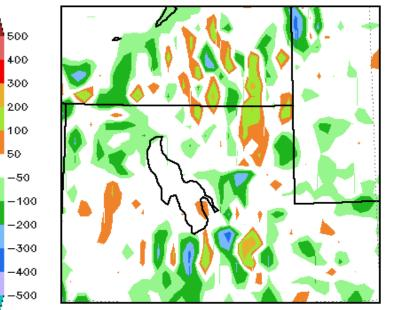
-50

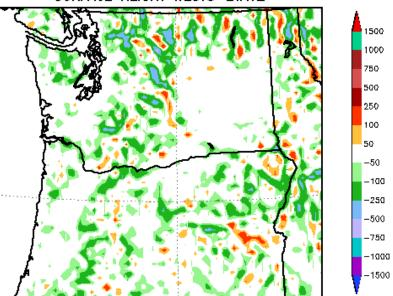
-100

-200

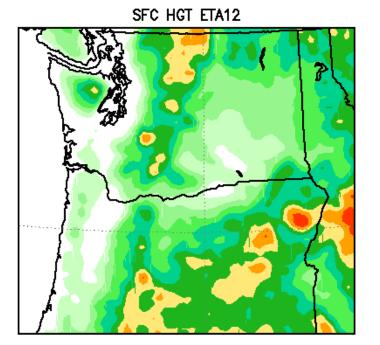
-300

-400 -500

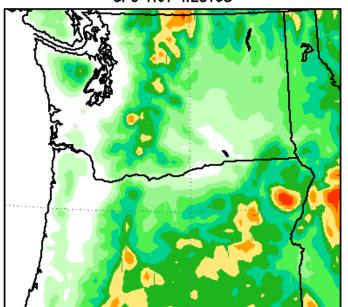




SURFACE HEIGHT WEST8-ETA12

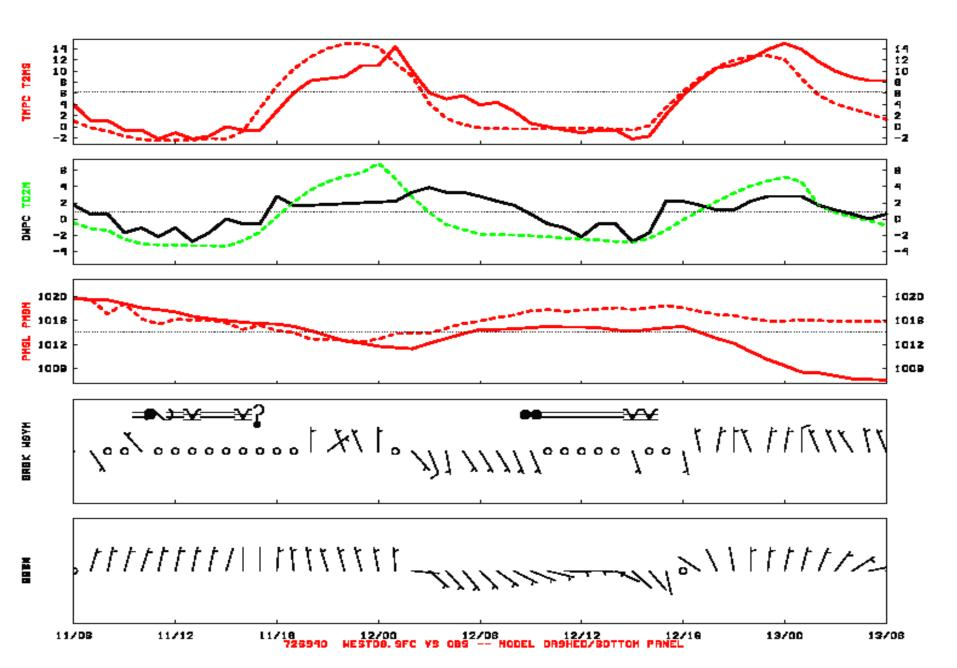




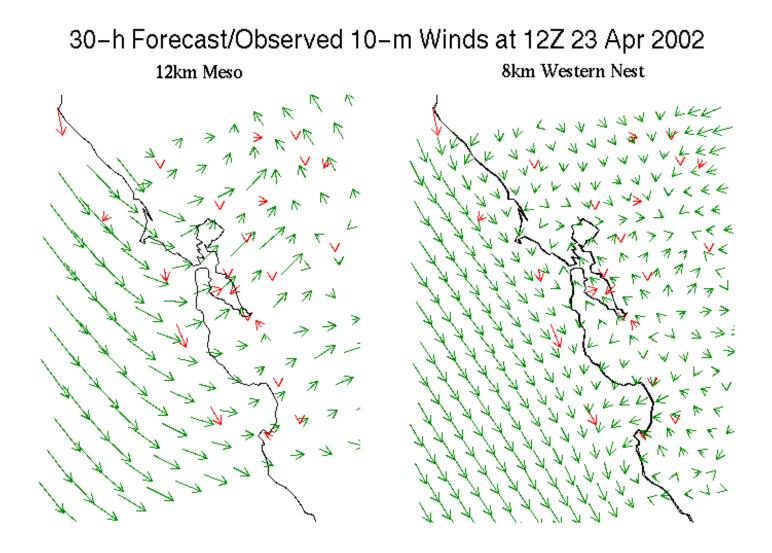


SFC HGT WESTO8

#### Salem, OR West-08 vs Obs from 06Z 2/11/03



### <u>12 km Meso Eta vs 8 km NMM Winds</u>

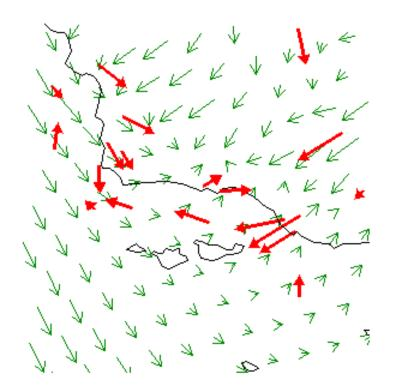


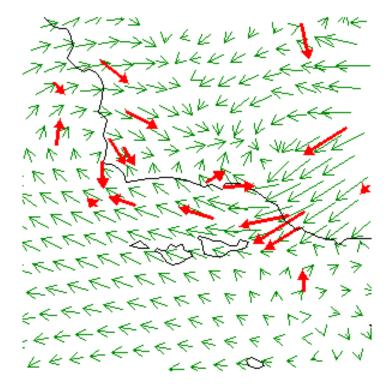
### 12 km Eta vs 8 km NMM Winds

42-H FCST/OBS 10-M WINDS AT 0000 UTC 06 FEB 2003

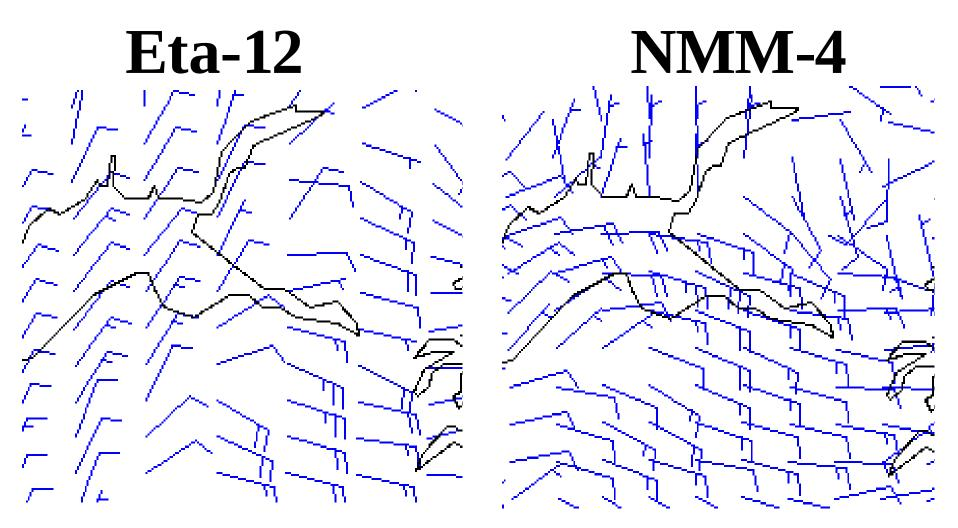
12KM ETA

8KM NMM WESTERN NEST





# <u>Alaska Case Eta-12 vs NMM-4</u> <u>17 March 2002</u>



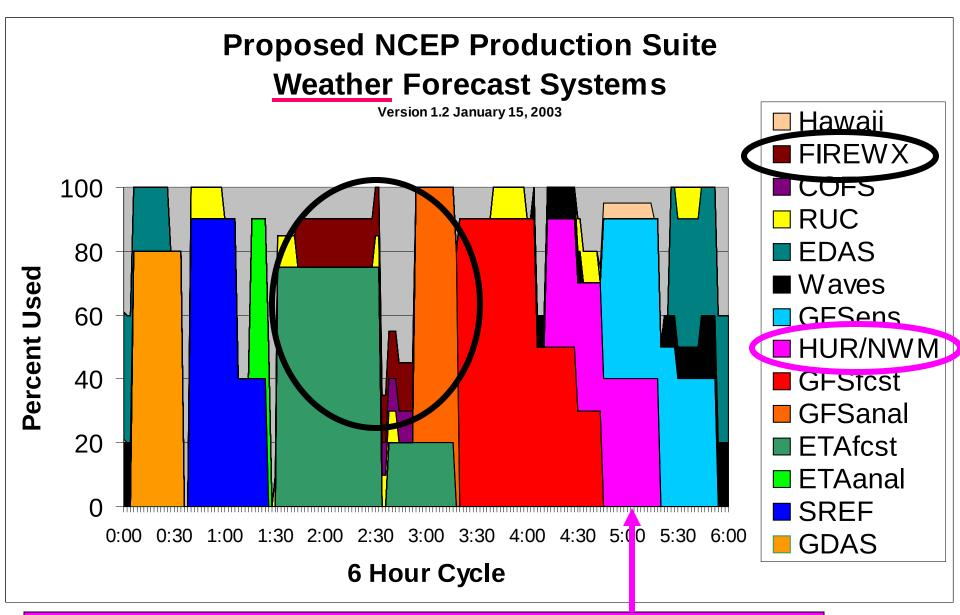
# <u>Negative Aspects of</u> <u>HiResWindow for FireWx</u>

- <u>One 48 hour run per day</u>, BUT fire weather guidance to be used for strategic (1-2 day) planning not for tactical purposes
- <u>Reliability</u> fire season nearly same as hurricane season so there will likely be conflict between NHC requests for runs of the GFDL hurricane model and need for HiResWindow to support fire weather
- <u>Timeliness</u> HiResWindow runs after GFS

# Vastly Improved Option Implemented By NCEP in May 2003

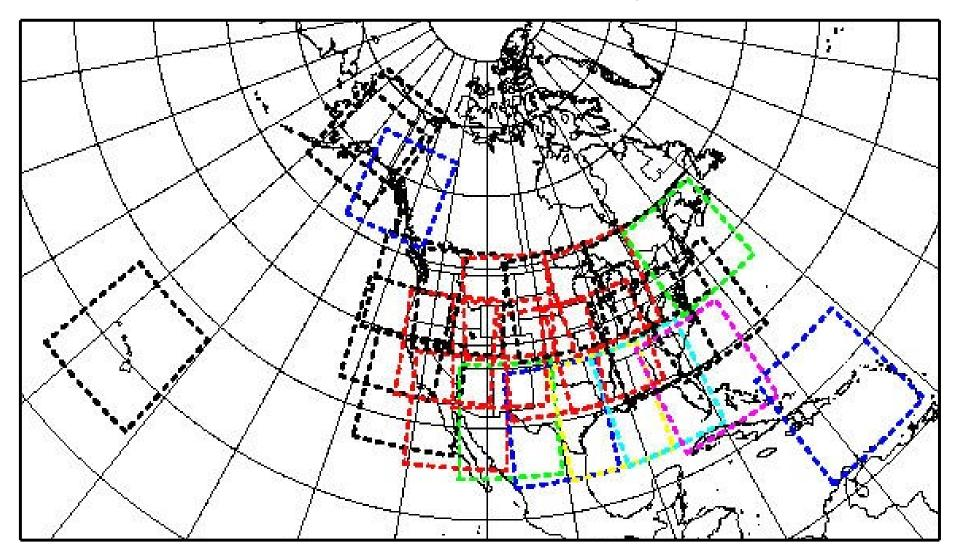
- EMC gave up some growth potential for Eta and built a Fire Wx/IMET Support run designed to run over the top of the Eta at all four runtimes of 00z, 06z, 12z & 18z
- Better than using HiResWindow because it has no conflict with hurricanes
- Established reduced domain nests patterned after NCEP's On-Call Emergency Response capability for Homeland Security
- Nests to run at 8 km resolution like the HiResWindow
- Only downside is smaller domain than HiResWindow
- Fixed lateral boundary problem in October which was causing height bias

#### **Wx Production Suite Made Up of Four Uniform Cycles per Day**



Hurricane & Nested Window Model (HiResWindow) occupy same run slot

### 26 Selectable 8 km Domains For Fire Weather / IMET Support Identical To 4 km Homeland Security Domains



# Fire Weather / IMET Support Run

- SDM receives request for run via coordination call with Boise, WR & SPC [et al?]
- Runs are made within 4 dedicated run slots at 0000z, 0600z, 1200z and 1800z running over the top of the Eta
- 8 km NMM run produces 3 hourly output grids
- Output grids (mapped to look just like HiResWindow) picked up by WR [et al?], clipped to relevant subregion and prepared for transmission to IMET laptops using same FX-NET procedure developed for Olympics.
- SPC gets their grids directly from NCEP

# Fire Weather / IMET Run Output

The FireWx grids are available out to 48 hours on the TOC ftp server (tgftp.nws.noaa.gov) under the following format: /SL.us008001/ST.opnl/MT.nmm\_CY.{CC}/RD.{YYYM MDD}/PT.grid\_DF.gr1\_AR.nest{xx} where

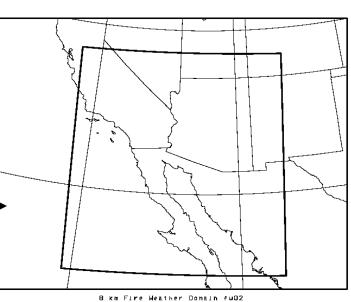
CC = 00, 06, 12, or 18

YYYYMMDD = the current date

xx = 01 - 26 (geographic location)

Filenames follow the convention: fh.{hhhh}\_tl.press\_gr.awpreg where hhhh = 0000, 0003, 0006, ... , 0048

File on TOC with gif of region



# Fire Weather / IMET Support Run

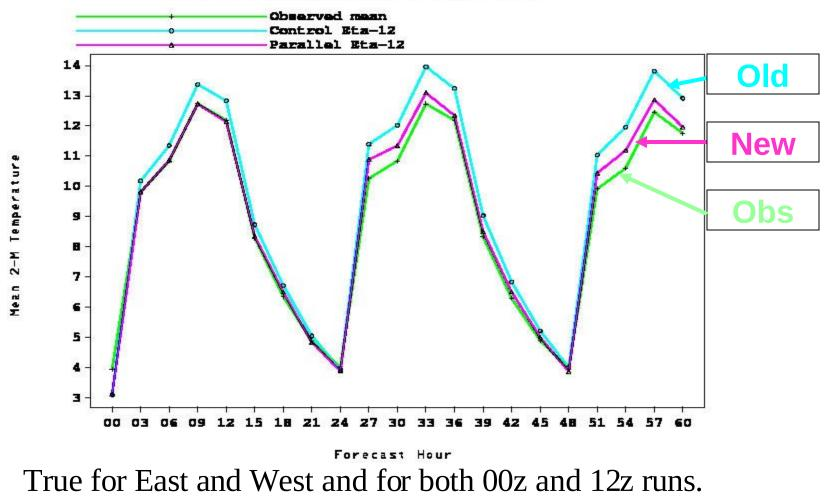
- Unfortunately, to view these runs required an upgrade to FX-NET which was deemed too risky in middle of Fire Weather season so these runs were not used by IMETs in 2003
- These runs were used by SPC in making their Fire Weather Outlooks
- These runs are being used by NCEP's HPC and OPC [et al?] during 2003-2004 Winter Weather Experiment
- We would like to increase resolution of these runs but not if that requires another upgrade to FX-NET working with WR & Boise

# July Upgrade Package for Eta-12 (Rogers)

- Gridscale cloud & precipitation (Ferrier)
  - Begin proper cycling of total condensate & ice/water rain/snow ratios
  - Upgrade microphysics and improve cloud radiation interaction
- 3DVAR analysis (Parrish)
  - Add direct analysis of WSR-88D radial velocity from NWS Multicast
  - Upgrade radiance processing begin use of NOAA-17 20x more
- Precipitation assimilation (Ying Lin)
  - Assimilation of GOES cloud top pressures
  - Assimilate Stage IV instead of Stage II hourly precip
- Increased output frequency and content (Manikin +) http://wwwt.emc.ncep.noaa.gov/mmb/tpb.spring03/tpb.htm http://wwwt.emc.ncep.noaa.gov/mmb/mmbpll/etapllsup12.etax/

# Surface Temperature Response: Reduced Daytime Hot Bias

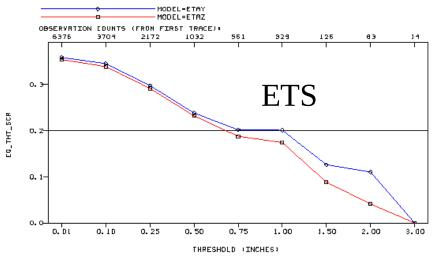
Mean 2-M Temp vs. sfc obs (122 cycle) over the Western US for ctl Eta-12 and parallel Eta-12 (with mod cld physics, assim of NEXRAD winds and GOES cloud) forecast from 200302201200 to 200305221200



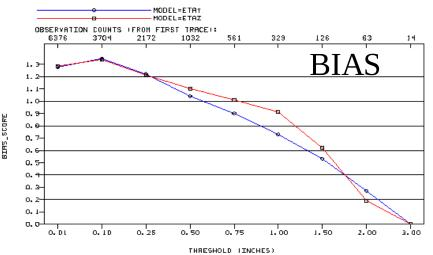
#### Impact of Use of Cloud-Top on 24 hr QPF Scores

#### 24 hour forecasts 24+36+48+60 hour forecasts Blue: cloud top assim; Red: Control

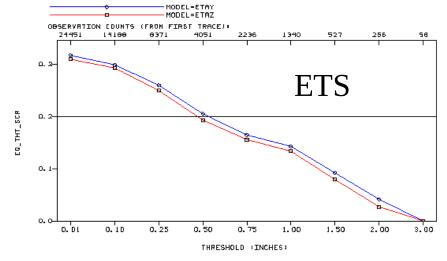
STAT=FH0 PARAM=APCP/24 FHOUR=24 v\_ANL=MB\_PCP v\_RGN=G211/RFC LEVEL=SFC VYMDH=2002D6260000-20020710230D



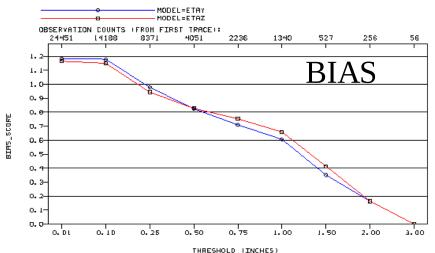
STAT=FH0 PARRM=RPCP/24 FH0UR=24 V\_ANL=MB\_PCP V\_R6N=6211/RFC LEVEL=SFC VYMDH=200206260000-200207102300



STAT=FH0 PARAM=APCP/24 FH0UR=24+36+48+60 v\_ANL=MB\_PCP v\_RGN=6211/RFC LEVEL=SFC VYMDH=200206260000-200207112300



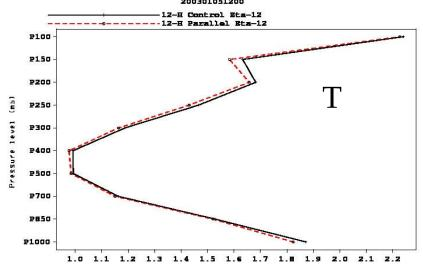
STAT=FH0 PARAM=APCP/24 FH0UR=24+36+48+60 V\_ANL=MB\_PCP V\_RGN=5211/RFC LEVEL=SFC VYMDH=200206260000-200207112300



### **Bundle Verification Results Upper-Air**

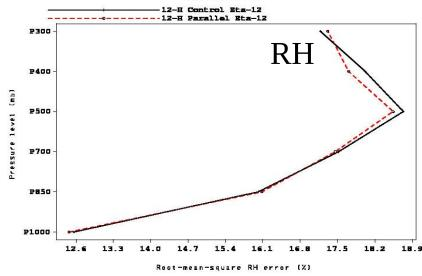
RMS temperature error vs. raobs over the CONUS for control Eta-12 (solid) and parallel Eta-12 (with winter 2003 bundle) 12-h forecast from 200209221200 to 200301051200

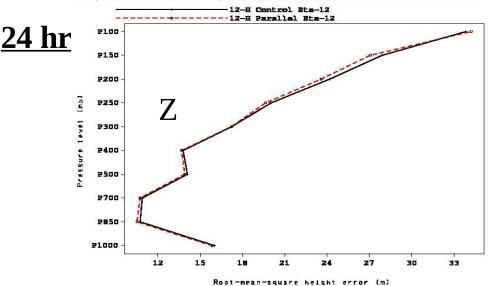
RMS height error vs. raobs over the CONUS for ctl Eta-12 (solid) and parallel Eta-12 (with winter 2003 bundle) 12-h forecast from 200209221200 to 200301051200



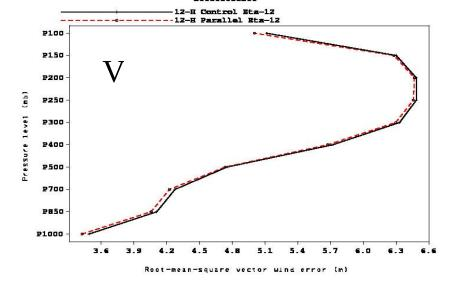
Root-mean-square temperature error (deg C)

RMS relative humidity error vs. raobs over the CONUS for ctl Eta-12 (solid) and parallel Eta-12 (with winter 2003 bundle) 12-h forecasts from 200209221200 to 200301051200





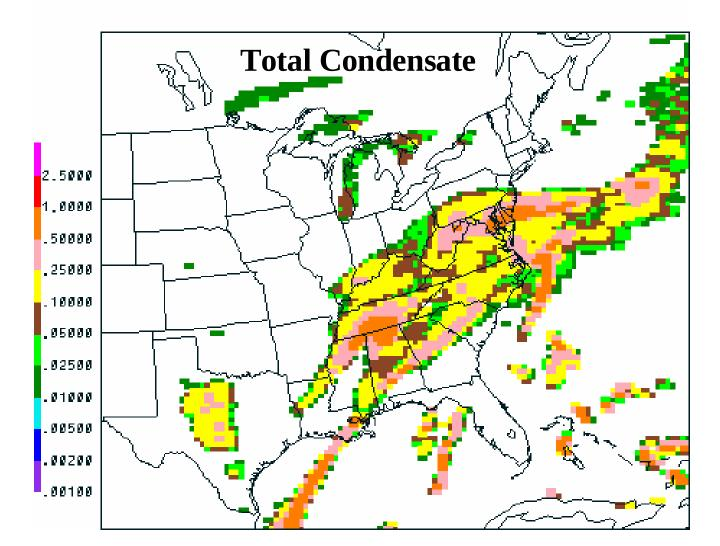
EMS vector wind error vs. raobs over the CONUS for control Etz-12 (solid) and parallel Etz-12 (with winter 2003 bundle) 12-h forecast from 200209221200 to 200301051200



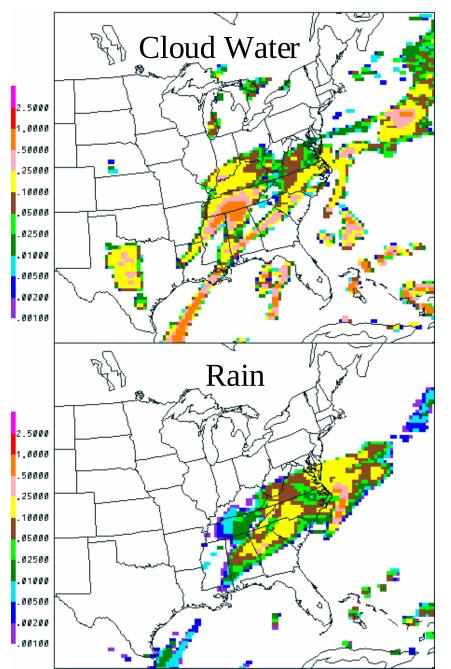
### Example of Total Condensate Field From Upgraded Eta Model Post

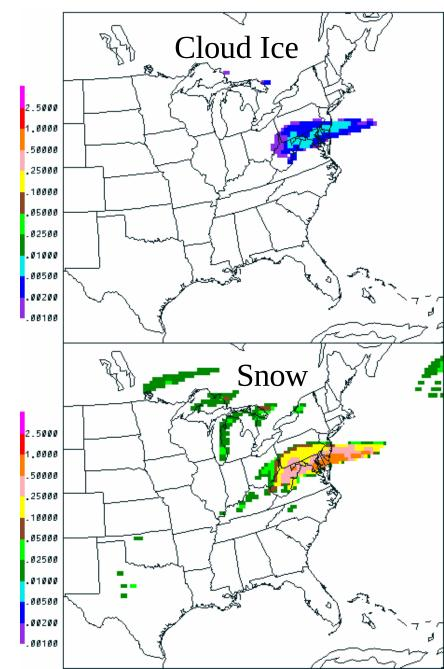
VALID 12Z Ø5 DEC Ø2

24-H FCST 32.5 KM LMB CON GRD

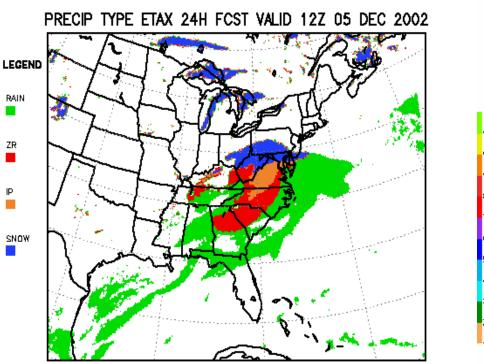


### Example of Hydrometeor Fields from Eta



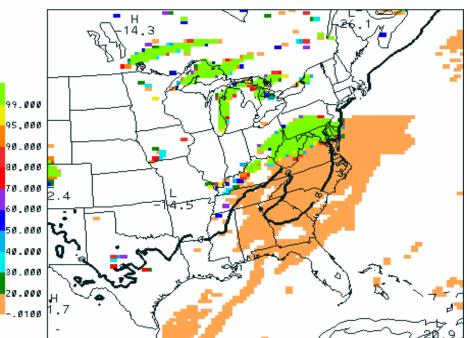


# Baldwin Diagnostic Precip Type vs Model Direct Percent Frozen



Baldwin Diagnosed Precip Type

Prent Froz Prep (%) VALID 12Z Ø5 DEC Ø2 ETAX run 24-H FCST 32.5 KM LMB CON GRD

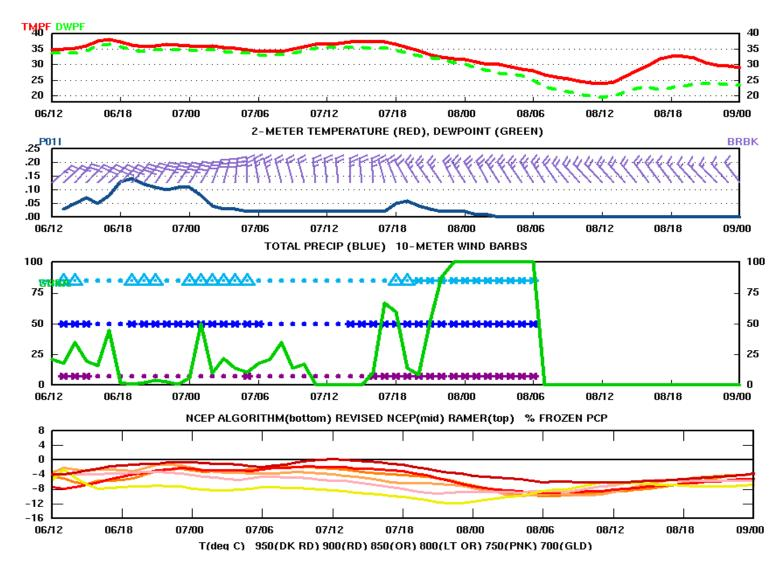


Percent Frozen Direct from Model's

 $\mathbf{O} \cdot \mathbf{I}$   $\mathbf{I}$   $\mathbf{O} \cdot \mathbf{I}$ 

### <u>Manikin's Precip Type Meteogram Page</u> http://wwwt.emc.ncep.noaa.gov/mmb/precip\_type/

725064 PLYMOUTH MA PTYPE FCSTS FROM OPERATIONAL ETA 12



### Manikin's Convective Forecasting Page

#### http://wwwt.emc.ncep.noaa.gov/mmb/svrfcst/index.html

#### SLP / 2M Dew Point

<u>00h</u>	<u>03h</u>	<u>06h</u>	<u>09h</u>	<u>12h</u>
15h	18h	<u>21h</u>	<u>24h</u>	<u>27h</u>
<u>30h</u>	<u>33h</u>	<u>36h</u>	<u>39h</u>	<u>42h</u>
<u>45h</u>	<u>48h</u>	<u>51h</u>	<u>54h</u>	<u>57h</u>
<u>60h</u>	<u>63h</u>	<u>66h</u>	Loop	

#### 2M Temperature

<u>00h</u>	<u>03h</u>	<u>06h</u>	<u>09h</u>	12h
15h	18h	<u>21h</u>	<u>24h</u>	<u>27h</u>
<u>30h</u>	<u>33h</u>	<u>36h</u>	<u>39h</u>	<u>42h</u>
<u>45h</u>	<u>48h</u>	<u>51h</u>	<u>54h</u>	<u>57h</u>
<u>60h</u>	<u>63h</u>	<u>66h</u>	Loop	

#### Sfc-Based CAPE

<u>00h</u>	<u>03h</u>	<u>06h</u>	<u>09h</u>	<u>12h</u>
<u>15h</u>	<u>18h</u>	<u>21h</u>	<u>24h</u>	<u>27h</u>
<u>30h</u>	<u>33h</u>	<u>36h</u>	<u>39h</u>	<u>42h</u>
<u>45h</u>	<u>48h</u>	<u>51h</u>	<u>54h</u>	<u>57h</u>
<u>60h</u>	<u>63h</u>	<u>66h</u>	Loop	

#### Most Unstable CAPE

<u>00h</u>	<u>03h</u>	<u>06h</u>	<u>09h</u>	<u>12h</u>
<u>15h</u>	<u>18h</u>	<u>21h</u>	<u>24h</u>	<u>27h</u>
<u>30h</u>	<u>33h</u>	<u>36h</u>	<u>39h</u>	<u>42h</u>
<u>45h</u>	<u>48h</u>	<u>51h</u>	<u>54h</u>	<u>57h</u>
<u>60h</u>	<u>63h</u>	<u>66h</u>	Loop	

#### Mixed Layer CAPE

<u>00h</u>	<u>03h</u>	<u>06h</u>	<u>09h</u>	<u>12h</u>
<u>15h</u>	<u>18h</u>	<u>21h</u>	<u>24h</u>	<u>27h</u>
<u>30h</u>	<u>33h</u>	<u>36h</u>	<u>39h</u>	<u>42h</u>
<u>45h</u>	<u>48h</u>	<u>51h</u>	<u>54h</u>	<u>57h</u>
<u>60h</u>	<u>63h</u>	<u>66h</u>	Loop	

#### NCEP ETA CONVECTIVE FORECASTING PAGE

The current forecast cycle is **00Z 06 Dec** with graphics finished at 23:54:36 EST Fri Dec 5 2003

This page displays 00/12Z Eta model forecasts of convective parameters from the operational 12-km Eta model Some of the newer fields such as 0-1km storm-relative helicity and <u>mixed-layer CAPE</u> are not widely available to the field, so this site offers a chance to examine more model output. Check out a complete documentation of the output from the <u>Eta Post Processor</u>.

NOTE: All displayed winds are in knots. Precipitation values are in inches.

GRIB files from the operational Eta-12 forecast can be found on the NCEP ftp server or at the <u>NWS Gateway server</u>. Descriptions of some of these output files can be found at the <u>EMC Eta Grid Domains</u> page.

#### .....

CHECK OUT THESE OTHER EMC WEB PAGES WITH CONVECTIVE FORECASTING INFO

Eta Meteograms

RUC Meteograms

Eta Forecast Soundings

#### .....

#### Get the forecasts for the previous 7 days here (link opens a new window):

SUNDAY	MONDAY	TUESDAY	WEDNESDAY	THURSDAY	FRIDAY	SATURDAY
<u>12z</u>						
<u>00z</u>						

#### ......

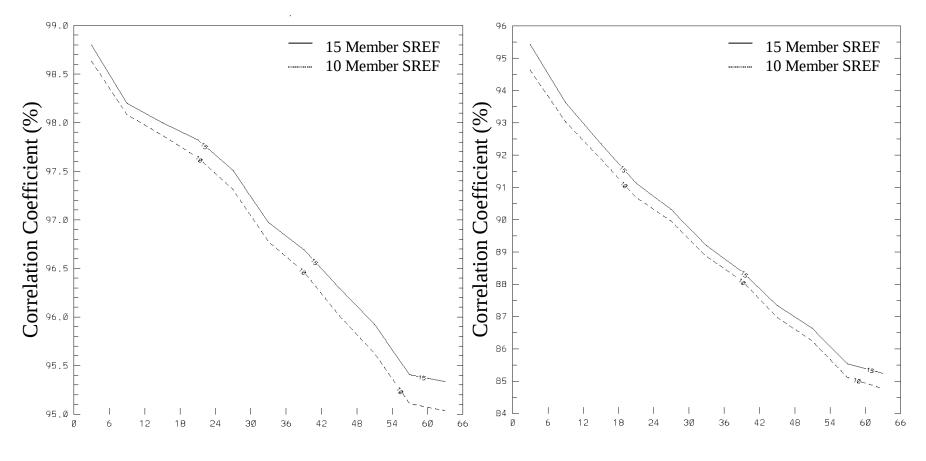
EMC DISCLAIMER : This web page is not "operational" and therefore not subject to 24-h monitoring by NCEP's Central Operations staff.

NWS Disclaimer

### **September Upgrade to Short Range Ensemble Forecast (SREF) System**

- Added 5 members based on Eta using Kain-Fritsch
- Additional GRIB output:
  - Requested by AWC, SPC, HPC Service Centers
  - Eta: Additional cloud and convective products
  - RSM: Additional convective fields and vertical levels
- Create BUFR Sounding File
  - BUFR Soundings for all 10 Eta ensemble members
  - Requested and used by SPC, HPC and AWC

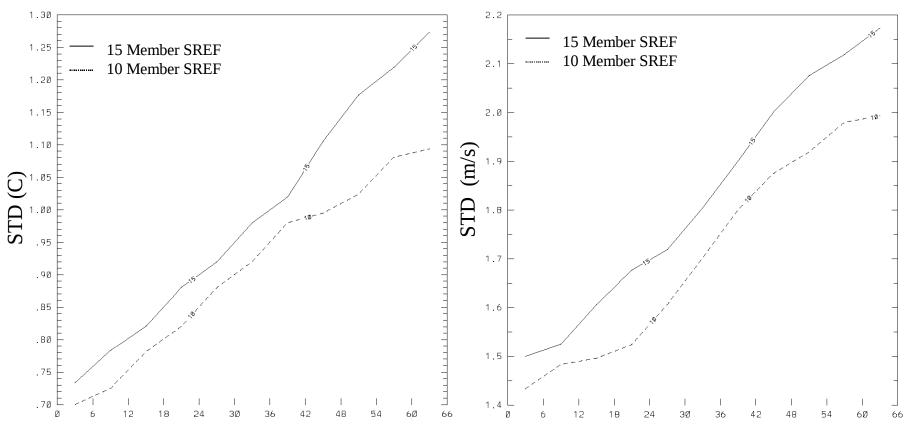
### September SREF Upgrade July 2003 Correlation Coefficients



#### 850 mb Temperature

850 mb U-wind

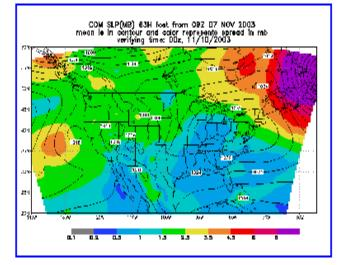
### September SREF Upgrade July 2003 Spread (Std. Deviation)



850 mb Temperature

850 mb U-wind

## http://wwwt.emc.ncep.noaa.gov/mmb/SREF/SREF.html



<u>General Weather Forecasting (site A, animation & zooming)</u> <u>General Weather Forecasting (site B, static, same products as A)</u> Specific Applications (<u>Aviation, Hydrology</u>, Energy and Fire Weather)

Project Description	References	R&D Site	<u>New Site</u>
Case Study	SREF Training	Verification	Other Links

PLEASE READ THE DISCLAIMER ON INFORMATION INCLUDED IN THESE WEB DOCUMENTS!

Environmental Modeling Center (EMC)

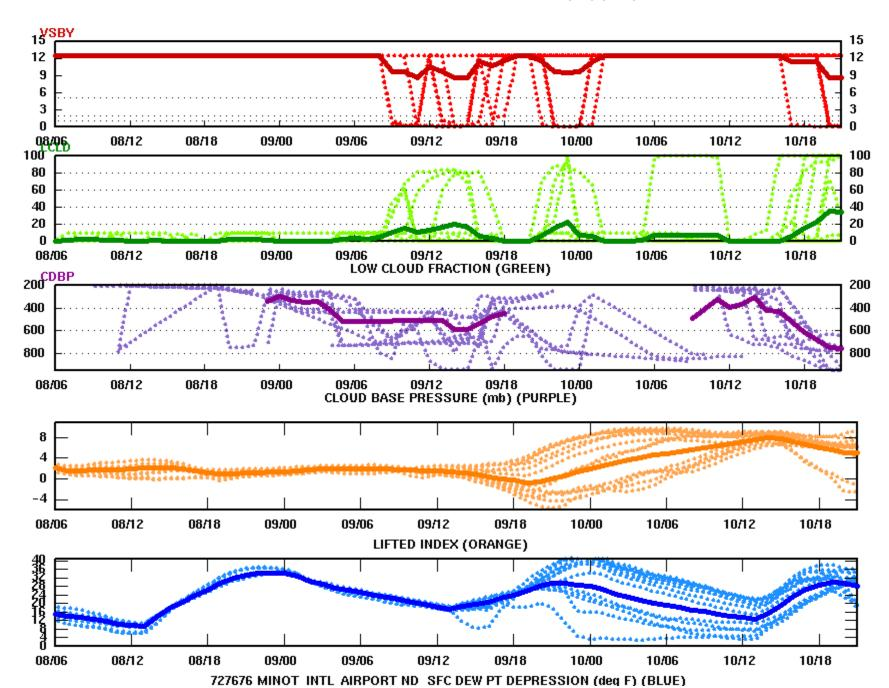
Transition to					
	Today's 21z run				
Past Day	y's Foreca	st(under	construc	tion)	
	SRE	F Home			
	SRE	F System	1		
<b>⊠</b> COM	ETA	RSM	KFE	TA	
15members	5members	5members	5men	ibers	
	]	Field			
Jet Str	eam	34Kft	18Kft	4.5Kft	
threshold(	(Knots)	60	80	100	
Icing	FL240	FL180	FL150	FL120	
(T & Rh algo)	FL090	FL060	FL030	FL000	
Tropopause (no RSM)		Height	Temp		
Frz-le (no RS		Height			
Cloud total	Mean&spr	Max	Min		
Cloud prob	Clear	Scattered	Broken	Overcast	
C&V and Fog	LIFR	🗹 IFR	MVFR	VFR	
(no RSM)	Visibility	Ceiling	Cloud top	Fog	
Сончес	tion	Cloud no RSM	Speed &dir		
Turbulence	FL420- FL390	FL390- FL360	FL360- FL330	FL330- FL300	
in the Layer (Ellrod algo)	FL300- FL270	FL270- FL240	FL240- FL210	FL210- FL180	
Intensity threshold	LGT	MDT	SVR		
Vertic Wind sl		1000- 950mb	950- 900mb	900- 850mb	
Max wind		Speed	Hght no RSM		

**SREF** Aviation webpage **Displays 65 products** For 2 cycles per day (4 in FY04) At 22 output times (00-63 hr) Individually or animated loops 5 member combined or 5 member subsets of 3 model configurations: Eta (using BMJ like opnl) **Regional Spectral Model** Eta using Kain-Fritsch 5 member subsets composed of Control run and two pairs Pairs initialized with +/bred-mode perturbations

### <u>Short Range Ensemble Forecast (SREF) System</u> <u>For January 2004 Implementation</u>

- Combines value of initial condition breeding, physics diversity and improved horizontal resolution
- 3 Meso Eta Model (BMJ) members
- 3 Regional Spectral Model (SAS new GFS & MPI)
- 2 Meso Eta with Kain-Fritsch members
- 2 Meso Eta with Relaxed Arakawa-Schubert (RAS)
- 2 Regional Spectral Model with RAS
- 2 Meso Eta with Kain-Fritsch Full Detrainment
- 1 Meso Eta with Ferrier Modified Shallow Convection
- BUFR soundings from RSM members as well as Eta
- Domain is full North American continent
- Resolution is 32/35 km versus 48 km

727676 ETA SREF 32 KM 60 LYR FCST VISIBILITY (km) (RED)



### **Air Quality Prediction at NCEP**

Jeff McQueen, Pius Lee, Marina Tsildilko, with Geoff DiMego, Hui-Ya Chuang and Eric Rogers

#### CONGRESSIONAL EARMARK Paula Davidson – NWS/HQ/OST Program Manager Vision

National Air Quality Forecast System which provides the US with ozone, particulate matter and other pollutant forecasts with enough accuracy and advance notice to take action to prevent or reduce adverse effects

#### **Strategy**

Work with EPA, State and Local Air Quality agencies and private sector to develop end-to-end air quality forecast capability for the Nation



### **National Air Quality Forecasting**

### **Planned Capabilities**

- Initial (1-5 years started FY2003) :
  - 1-day forecasts of surface ozone  $(O_3)$  concentration
  - Develop and validate in Northeastern US in 2 years
  - Deploy Nationwide within 5 years
- Intermediate (5-7 years):
  - Develop and test capability to forecast particulate matter (PM) concentration
    - Particulate size  $\leq 2.5$  microns
- Longer range (within 10 years):
  - Extend air quality forecast range to 48-72 hours
  - Include broader range of significant pollutants
- <u>Program has purchased additional computer power</u> to perform AQF and promised this increment for perpetuity

### **National Air Quality Forecasting**

### **Initial Operational System**

#### Linked numerical prediction system

NCEP Eta-12 mesoscale model for meteorology & its evolution

EPA community multi-scale air quality model (CMAQ) for ozone & eventually PM

Consistent model structures for interaction of urban thru continental scales

#### AQ Observational Input:

1999 EPA emissions inventory

Meteor. Dependent biogenic emissions

Climatological averaged mobile sources

#### Gridded forecast guidance products

NCEP delivers ozone grids to NWS TOC / Communications Gateway

EPA picks up and passes to State agencies

State agencies issue official forecast

#### Verification basis

EPA ground-level ozone observations

#### Customer outreach/feedback

State and Local AQ forecasters coordinated with EPA

Public and Private Sector AQ constituents

### Air Quality Prediction System Components

#### Eta-CMAQ Post:

Interpolate from eta to 22 CMAQ sigma levels

- Additional fields for AQ (pbl height, canopy cond., etc)
- Eta Product Generator: Interpolate to CMAQ C grid

### PREMAQ: Process static & met dependent emissions

#### Volatile Organic Compounds (VOCs)

Biogenic (>50% of emissions): Strong met. dependence (T, PAR) Mobile (~25% of inventory) Large diurnal & day-of-week variations Evaporative Emission ~ temperature

Other anthropogenic - assume no diurnal met influence

#### Nitric oxides (Nox)

Major fossil-fuel power plants (~35%) t dep & maint sched Mobile (~30%) temp & wind dependence Soil (~10%) temp & soil moisture dependence Other anthropogenic (25%) – Lightning - not modeled

- CMAQ: Community Multi-scale Air Quality Model
- CMAQ Product Generator: Output sfc ozone in Grib

### **AQF Specifications**

- Development Test & Evaluation was run in 2003
- <u>Operational Test & Evaluation to be run in 2004</u>
- IOC Northeastern US Domain :
  - 166x142 Lambert-ConformalArakawa C grid
  - 12 km grid spacing
  - 22 sigma-P levels to 100 mb
  - 35 minutes for a 48 hour forecast (33 tasks)
- Initial Conditions:: CMAQ forecast with new Eta forecast every 6 hours
- Boundary Conditions : Constant
- Data Assimilation: None

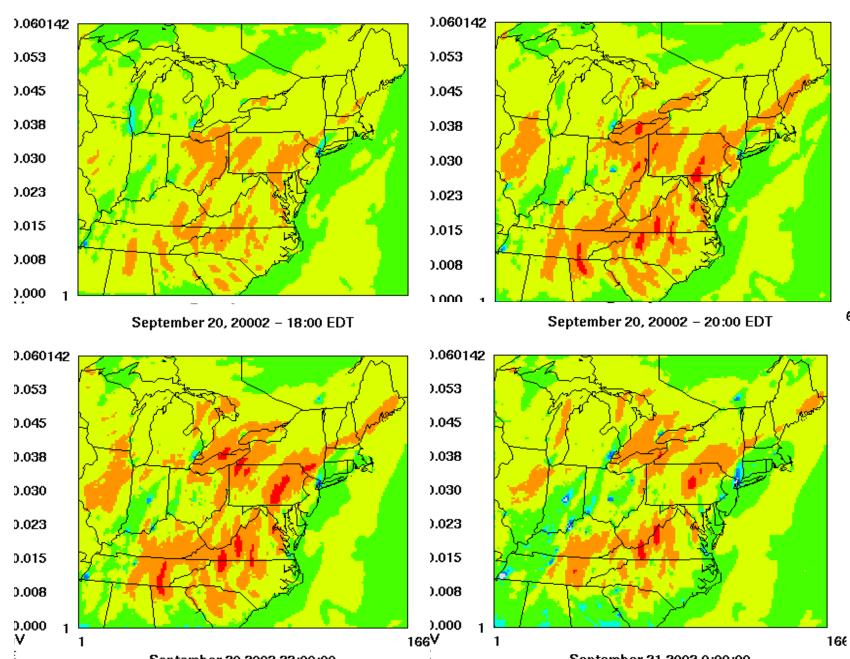
### **CMAQ Capabilities**

- Chemical Transport Mechanism
  - Advection: Piecewise Parabolic method (PPM)
  - Vertical Diffusion: Asymmetric Convective Model (ACM)
  - Horizontal Diffusion: Eddy-diffusivity with Kh grid size dependent
- Cloud processes: Aqueous chemistry & sub-grid clouds from RADM: OFF
- Plume-in-Grid: Subgrid Lagrangian plume effects: OFF
- Dry Deposition: M3dry: deposition velocities computed from the Pliem-Xu LSM
- Gas-Phase Chemistry Mechanisms:
  - Smaller Carbon Bond 4 (CB4), limited species Use Chemical steady states
- Gas-phase Chemistry Solver: Fast Henkel solver
- Aerosols:
  - Inorganic, 2nd anthropogenic & Speciated primary emissions (Carbon, sulfate, nitrates) OFF
- Particulates, Visibility, Acid Deposition & Air Toxics OFF

#### **Retrospective Test Results: Predicted Surface Ozone Concentrations**

September 20, 20002 - 14:00 EDT

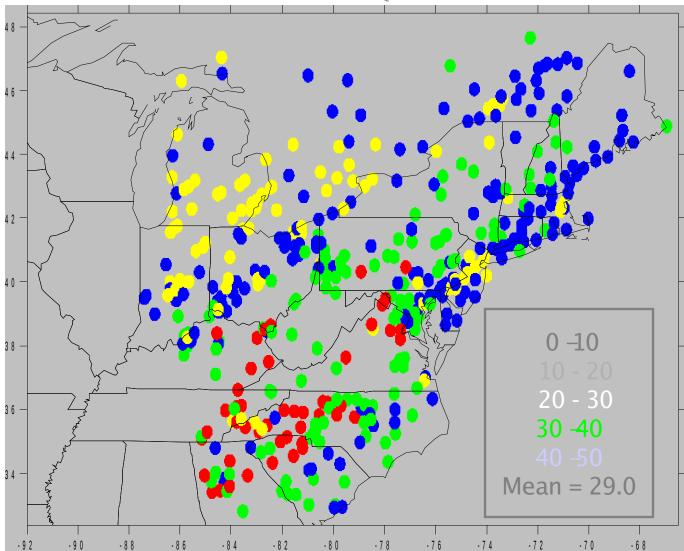
September 20, 20002 - 16:00 EDT



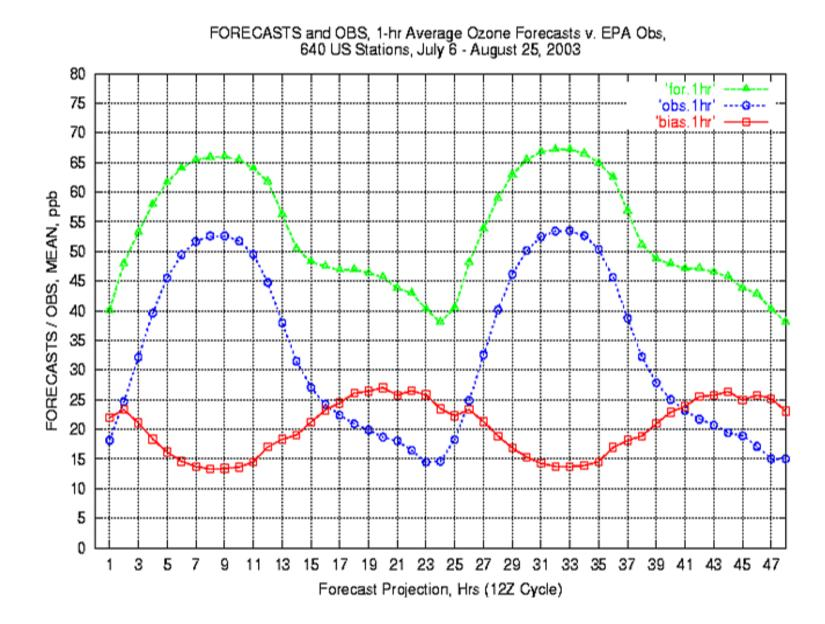
6

# $\frac{DT\&E Spatial Evaluation vs Obs}{Hourly O_3}$

**Root Mean Square Error** 



#### CMAQ(green), Obs(blue), Bias(red) after land-use correction







### NCEP Regional Reanalysis

http://wwwt.emc.ncep.noaa.gov/mmb/rreanl/index.html

Fedor Mesinger<sup>1</sup>, Geoff DiMego<sup>2</sup>, Eugenia Kalnay<sup>3</sup>, Perry Shafran<sup>4</sup>, Dusan Jovic<sup>4</sup>, Wesley Ebisuzaki<sup>5</sup>, Jack
Woollen<sup>4</sup>, Yun Fan<sup>6</sup>, Robert Grumbine<sup>2</sup>, Wayne Higgins<sup>5</sup>, Hong Li<sup>3</sup>, Ying Lin<sup>2</sup>, Kenneth Mitchell<sup>2</sup>, David Parrish<sup>2</sup>, Eric Rogers<sup>2</sup>, Wei Shi<sup>6</sup>, and Diane Stokes<sup>2</sup>

<sup>1</sup>NCEP/EMC and UCAR, <sup>2</sup>NCEP/EMC, <sup>3</sup>Univ. of MD, <sup>4</sup>NCEP/EMC and SAIC/GSO, <sup>5</sup>NCEP/CPC, <sup>6</sup>NCEP/CPC and RSIS

### Motivation for Regional Reanalysis

- Create long-term set of consistent climate data on a regional scale on North American domain
- Superior to NCEP/NCAR Global Reanalysis (GR) due to:
  - use of higher resolution regional model (the Eta model)
  - Advances in modeling and data assimilation since 1995, especially:
    - Precipitation assimilation
    - Direct assimilation of radiances
    - Land-surface model updates

### Regional Reanalysis System Design

- Fully cycled 3-hr EDAS
- Lateral boundary conditions supplied by Global Reanalysis 2 (GR2)
- Free forecasts made out to 72 hr every 2.5 days, using GR2 forecast boundary conditions
- Pilot Test resolution 80-km, 38 layers
- Production resolution: 32-km, 45 layers
- Domain covers North American continent
- RR time period: 1979-2003 (continued later in near-real time, as in CDAS)

#### Data Used in Global Reanalysis and Regional Reanalysis

Dataset	Details	Source
Radiosondes	Temperature, winds, moisture	NCEP/NCAR Global Reanalysis (GR)
Dropsondes	Same as above	GR
Pibals	Wind	GR
Aircraft	Temp. and wind	GR
Surface	Pressure	GR
Cloud drift winds	Geostationary satellite	GR

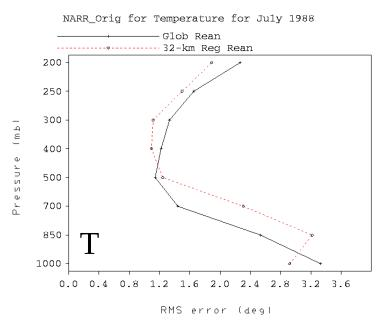
#### Data Added or Improved Upon for Regional Reanalysis

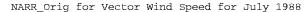
Dataset	Details	Source
Precipitation	CONUS (with PRISM), Mexico, Canada, CMAP over oceans	NCEP/CPC
TOVS-1B radiances	Winds, precipitable water over oceans	NESDIS
Surface	Temperature, wind, moisture	GR
TDL Surface	Pres, temp, wind, moisture	NCAR
COADS	Ship and buoy data	NCEP/EMC
Air Force Snow	Snow depth	COLA and NCEP/EMC
SST	1-degree Reynolds, with Great Lakes SSTs	NCEP/EMC, GLERL
Sea and lake ice	Contains data on Canadian lakes, Great Lakes	NCEP/EMC, GLERL, Canadian Ice Center
Tropical cyclones	Locations used for blocking of CMAP Precipitation	Lawrence Livermore National Laboratory

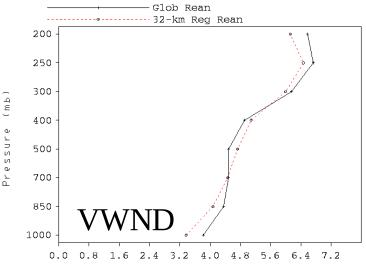
### Surface Data Assimilation

- Reduction of time-window for sfc obs in 3DVAR
   Reduces noise, improves analysis and 3-hr first guess
- Exclude 2-m land surface station air temperatures:
  - Harm the analysis so that first guess is worse
  - Increases upper-air errors: T at 850- and 700-mb, winds at mid- and upper troposphere (!)
  - Removal from analysis decreases errors
- Led to turning off these same data in operational Eta 3DVAR 10 September 2003

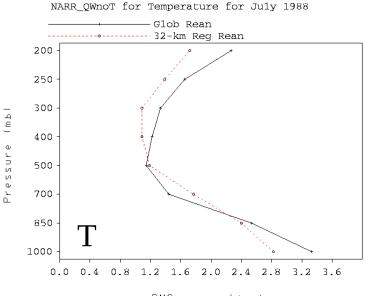
#### **Full Assimilation**





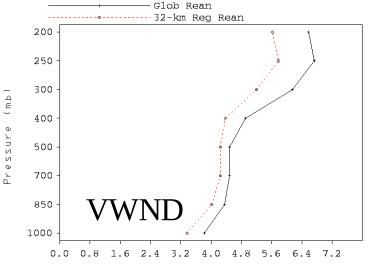


No 2-m T anal.

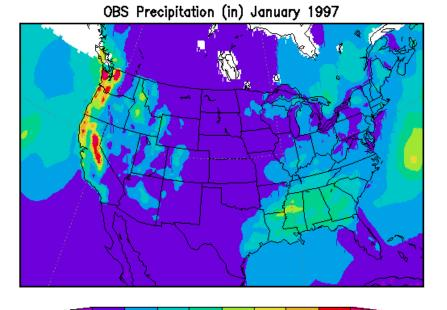


RMS error (deg)

NARR\_QWnoT for Vector Wind Speed for July 1988

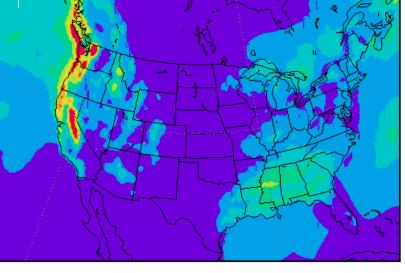


#### January 1997 Precipitation Results





NARR Precipitation (in) January 1997





### Unique RR Achievement

 Completed 24 years of RR production in just over 3 months, running 4 simultaneous streams, on old NCEP Production half of IBM Class-VIII

### Work in Progress

- Getting data subsets to distribution centers

   National Climatic Data Center
  - National Centers for Atmospheric Research
  - San Diego Supercomputing Center
  - University of Maryland
- Preparing DVD for AMS Bulletin article
- Preparing R-CDAS for perpetual running of RR system by NCEP's CPC







#### N **NCEP** Proposal for: Downscaling C Model Grids for NDFD Out To 8 Days Ε P Geoff DiMego 21 October 2003

where the nation's climate and weather services begin

### <u>OUTLINE</u>

- Purpose of Downscaling
- Chronology
- Relevance to NDFD
- Extension to Day 8
  - Background
  - Feasibility
  - Proposal
- Product Generation & Distribution
- Exit Strategy
- Steps for Implementation
- NCEP Concerns

### **Purpose of Downscaling**

- Extend the information content of coarse model prediction fields to finer scales that reflect the influence of detailed local effects such as terrain and or land-surface
- Initialization of NDFD especially at day 8
- Analysis of Record needed to verify NDFD

### <u>CHRONOLOGY</u>

- Request from Glahn & Livesey for Analysis of Record to verify NDFD (unofficial & unfunded)
- Request from Jack Hayes/Brad Colman for 1-page proposals for downscaling approaches:
  - 25 year 2 km climo of sensible wx by downscaling 25 year 32 km NARR used as observed basis for MOS/Neural Net development to downscale NARR & GR forecasts to 2 km
  - Local model with nudging
  - Anomaly techniques (Lord & Toth)
- First approach (preferred) had long timeline (2+ yrs)
- Brad Colman came to EMC based on strong desire for something to help forecasters with NDFD in the short term -- led to idea to downscale GFS guidance using reduced domain Eta extension to 8 days

### **Relevance to NDFD**

- Immediate need of the NWS Field is for high res grids to initialize GFE/IFPS/NDFD especially at day 8:
- High resolution grids of at least 5 km with a preference for 2.5 km
- Grids with uniform content out to day 8 at least once per day (currently using MRF grids which will be replaced by 4/day GFS so demand may be for more than just once per day)
- NDFD parameters (sensible weather) but preferably full 3-D grids to populate GFE / IFPS in anticipation of improving SMART TOOLS

### Extension to 8 Days: Background

- Original discussion with Brad called for a single 24 hour Eta-12 forecast cold-started from 6.5 or 7 day GFS forecast (would have major spin-up problems)
- EMC countered with extension from 60 hr for small (1/6<sup>th</sup>) domain and run instead of 06z extension
- NCEP Director pushback eliminated option to run instead of 06z extension
- EMC adjusted plan to push current 60 hr primary run from 60 hr to 84 hr with computer upgrade
- Colman pushback eliminated option to wait until after computer upgrade (06/04)

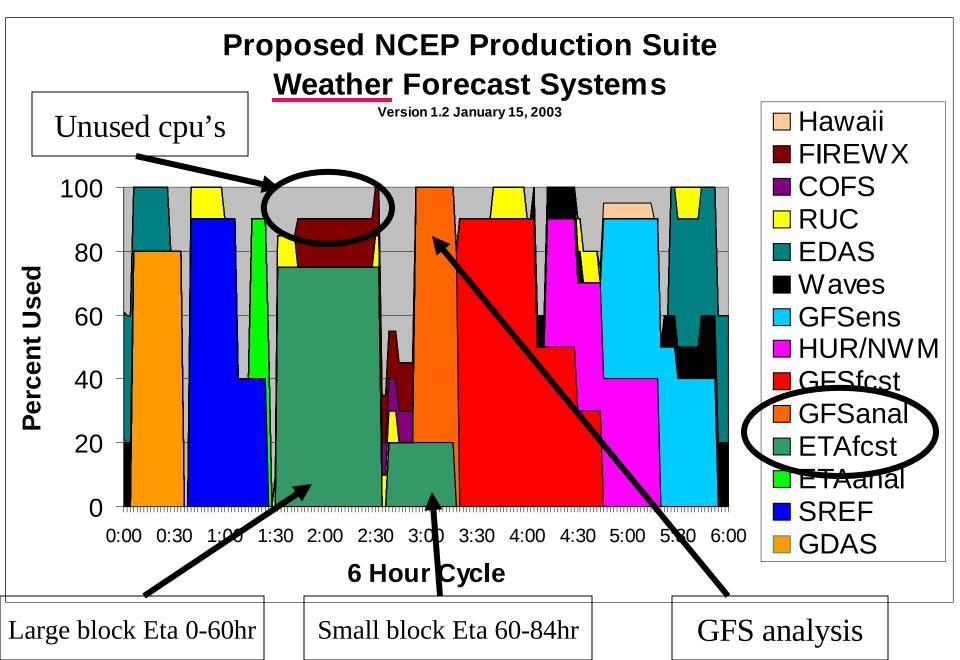
### Extension to 8 Days: Feasibility

- Eta extension will produce the desired effect of downscaling the GFS solution because the GFS synoptic scale forecast will dominate the Eta solution in the interior through the effects of the lateral boundary conditions especially for this small a domain and for this long of a prediction
- EMC/CPC have run Eta for extended periods before with no ill effects (but on larger domain)
  - 10+ days with MRF forecast lateral boundaries
  - 90+ days with Global Reanalysis lateral boundaries

### Extension to 8 Days: Proposal

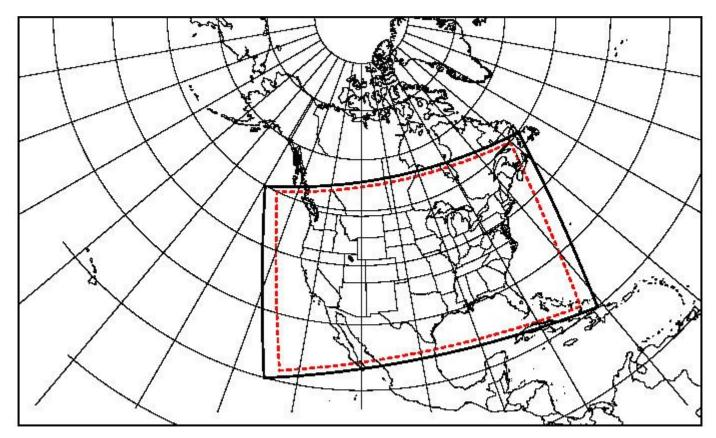
- Currently run Eta-12 in 2 pieces:
  - Large block of machine to make 0-60 hr fcst
  - Small block of machine to make 60-84 hr extension
- Proposal is to:
  - Make first block bigger to make 84 hr fcst in same time window as 60 hr is taking now (NCO has verified availability of sufficient processors to do this)
  - Use small block (no change in cpu resource) to run 4.5 day (84-192 hr) extension for small domain (1/4.5=2/9th)
- Initially, can run CONUS domain (2/9<sup>th</sup>) at 06z &18z
- Subsequently, might also run OCONUS domains for AK (1/7<sup>th</sup>), HI (1/25<sup>th</sup>) & PR (1/25<sup>th</sup>) at 00z &12z

#### **Wx Production Suite Made Up of Four Uniform Cycles per Day**



# Reduced Eta Domains Which Would Allow5or 6 Day Extension in Same Slot as Current1

### Day Extension on Full Domain



Domain could be slightly larger since we only need to extend 4.5 days so we only need to reduce domain to 2/9th

### Product Generation/Distribution

- Regional subsets of 12 km Eta grids made available to Regional Offices from TOC server via WAN or dark fiber
- \*Regions download, convert to NeTCDF and distribute to their WFO's using LAN's & LDM
- \*WFO Downscales 12 km Eta grids using national form of SMART INIT (Tim Barker)
- Eventually, downscale 12 km Eta grids centrally
  - Take advantage of full 3-D Eta-12 grids available centrally
  - Produce much smaller volume of 5 km NDFD parameter grids (GRIB2) which are 2-D sensible weather fields

\*Can't be decided by NCEP – must be worked from NWS/HQ & CIO & Regions NCO is concerned about overloading comm's & TOC processing capability NCEP is concerned about getting locked into doing this extension forever

### Steps to Implementation

- NCO to validate strategy in general and verify availability of processors in particular done
- Precise definition of products (almost done)
- Precise definition of product form (GRIB or GRIB2)
- Resolve exact distribution / comm's path all the way into AWIPA/GFE/IFPS so NDFD benefits
- Assurance that MIC's in all regions embrace this strategy and the field forecasters can use the resulting guidance grids

### Analysis of Record (AoR)

- Forecasters want one (in near real-time)
- NWS/HQ wants one to verify NDFD
- Glahn & Livesey expressed desire for a centrally generated AoR in October 2002 but said there were no resources available
- This and other possible uses / requirements (e.g. Surface Transportation and Local Modeling etc) were enough justification to start thinking

### EMC's AoR Concept

- Can't just apply simple 2-d analysis to surface data even though we have tens of thousands of mesonet obs, we have millions of grid-points
- Need a 3-d forecast model to obtain proper solution dictated among observed data, terrain & lower boundary forcing and synoptic forcing
- Propose to apply tried & true NCEP 4-dimensional data assimilation technique of forecast-analysis cycle at high resolution (2 km) with cost cutting measures to make feasible in production

### EMC's AoR Concept

- NCEP's 4DDA (EDAS) uses full complexity of NOAH Land-Surface Model and assimilation of precipitation data to ensure lower-boundary states are optimal
- Use WRF-NMM as assimilating model to include nonhydrostatic effects in terrain following coordinate
- Nudge prediction in free atmosphere to existing solution provided by operational Eta-12 (NAM-WRF)
  - Allows focus of 3DVAR on surface where we have majority of truly mesoscale observations
  - Allows use of coarser resolution in vertical (20 vs 60 levels)
- 3DVAR can be (is being) tuned to be primarily 2dimensional with anisotropic covariance structures that follow the terrain and depend on atmospheric flow

### EMC's Downscaling Concept

- Apply EMC's AoR concept to 25-year North American Regional Reanalysis (2-2.5 FTE+CPU)
- Produce 25 years of 2 km sensible weather grids
- Use with NARR & GR free forecasts to produce MOS/NN coefficients for use with NCEP model guidance to produce downscaled results for every gridpoint at every WFO (? FTE primarily MDL)
  - Produce just NDFD variables (sensible weather)
  - Produce 3-d variables for high res input to SMART INIT to allow forecaster to add value via GFE and IFPS in producing the actual NDFD fields

# <u>Where (or Whether) to Downscale</u> <u>NARR and Perform AoR</u>

- Need substantial computer power to produce 2 km downscaled NARR even if done just every 3 hours – might have to settle for 5 km
- Near real-time AoR would take ~15% of current machine 24 hours a day to do hourly AoR at 2 km with 6 hour delay (to get precip)
- EMC needs direction and resources if either of these are to pursued. Regions might want to push through their RDs.

# Eta Upgrade Package Targeted for January 2004 Implementation

- Parallel testing with both 32-km and 12-km EDAS/Eta parallel systems is ongoing
- Upgrades being tested include:
  - Upgrade of NOAH Land-Surface Model from version 2.3.2 to version 2.7
  - Adjustment of biases in the multi-sensor precipitation analyses using daily gauge data
  - Upgrades to the Eta 3DVAR analysis
    - Include use of GOES-12 radiances
    - Better code with vastly improved memory use

### Noah LSM Changes: Version 2.7 versus Ops Eta 2.3.2

- 1 Reduce cool season daytime cool bias, especially over snow
- remove vegetation effect in snow albedo formulation
- change patchy snow cover parameters
- when fractional snow cover present, separate the calculation of surface evaporation over snow-covered and non-snow covered patches
- 2 Reduce warm season daytime warm bias
- reduce vegetation-dependent soil moisture threshold
- decrease thermal-roughness length coefficient (CZIL)
- diurnal surface albedo function of solar zenith angle
- 3 Reduce nighttime cool bias
- increase ground heat flux at night by
  - -- increase thermal heat capacity of soil medium
  - -- increase depth of lower boundary condition on soil temperature
- 4 Improve snowfall (precip-type) diagnosis in land-sfc physics
- pass fraction of frozen precip from Eta microphysics to land-sfc module

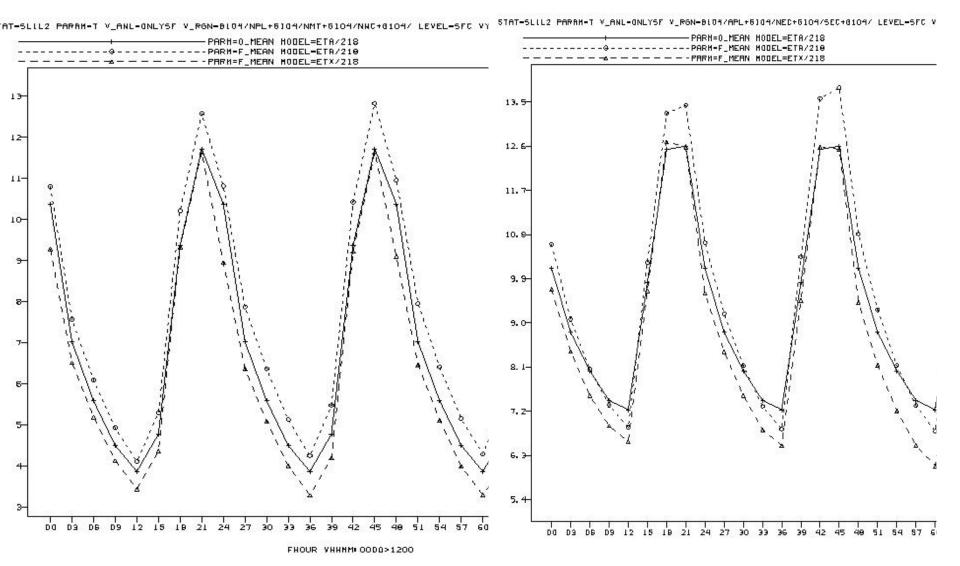
#### 5 -- Miscellaneous

- move soil heat flux calculation to end of SFLX
- small bug fix to calculation of thermal diffusivity of the soil medium
- increase sea-ice albedo from 0.60 to 0.65.

#### 2-m T

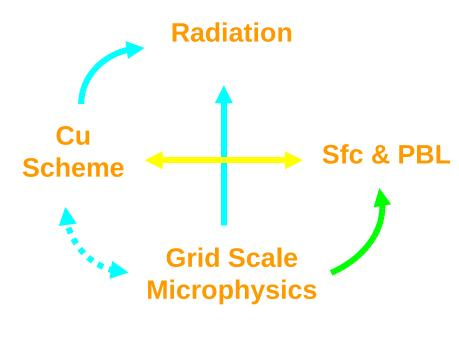
#### West

#### East



## <u>"THE PHYSICS WHEEL OF</u> <u>PAIN"</u>



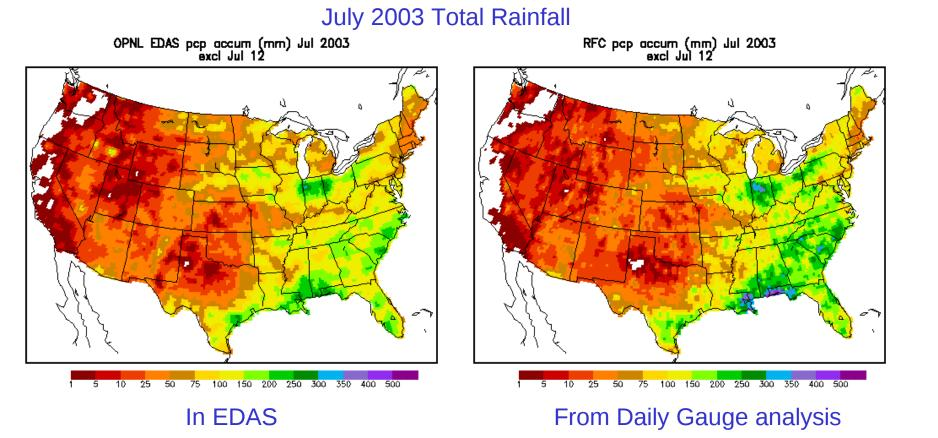


Compliments of Dr. Jaiyu Zhou (NOAA/OST)

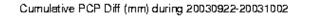
- 1. Hydrometeor type (phase)
  - Cloud optical properties
  - Cloud overlap (merging Cu, grid-scale cloudiness)
  - Cloud fractions
- 5. Precipitation
- 6. Sfc energy fluxes
- 4. Convection, PBL evolution, precipitation

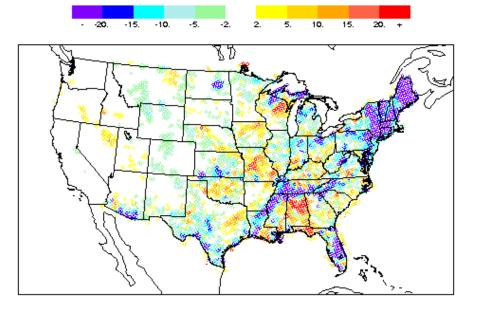
### Improving Precipitation Assimilation

Hourly multi-sensor (radar+gauges) precip analysis used as input for Eta/EDAS precipitation assimilation tends to have a <u>low bias</u>, leading to drier soil:



### Bias Adjustment of Hourly Analyses for EDAS





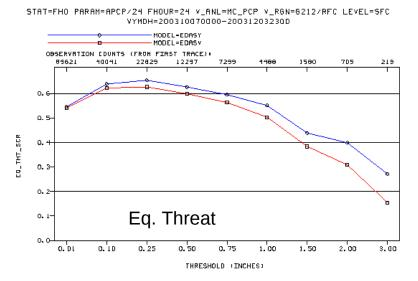
- Each day, compare 24h
   EDAS precip (12Z-12Z) to daily gauge analysis
- 2. Add the difference to a precipitation budget history file

Use the <u>budget history file</u> to adjust hourly precip input.
 Goal: to 'pay off the debt' in 1 day. Limit of adjustment: +/ 20% of pre-adjustment total

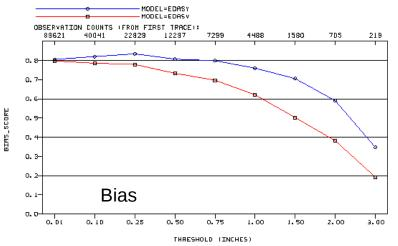
#### Impact in 32km Parallels, 20031006-20031204

EDAS precip scores

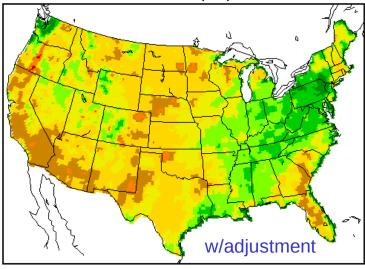
#### w/adjustment; control



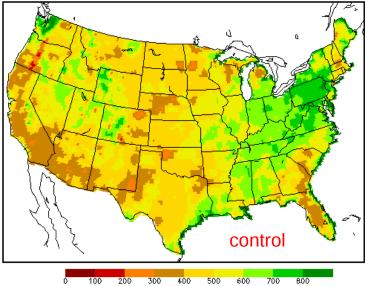
STAT=FH0 PARAM=RPCP/24 FHOUR=24 V\_ANL=MC\_PCP V\_RGN=6212/RFC LEVEL=SFC VYHDH=200310070000-200312032300



ETAY 0-200cm Soil Moisture (mm) 12Z 04 Dec 2003





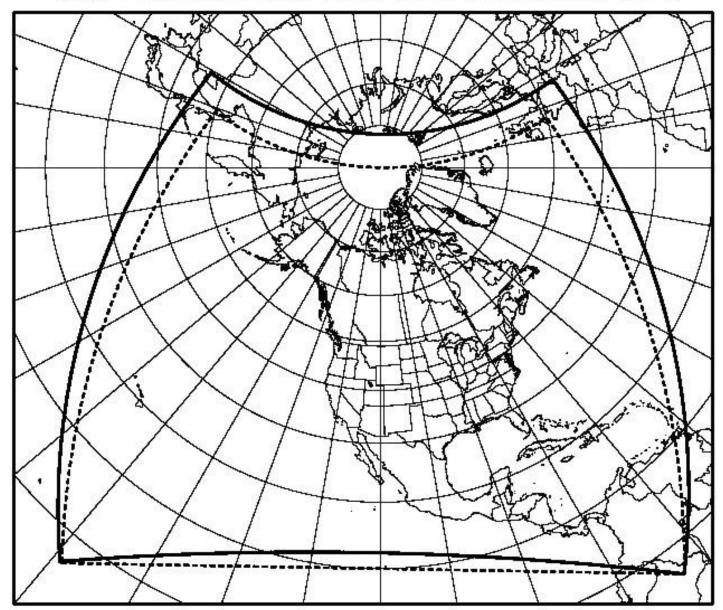


# **Eta Upgrade Package Targeted for Later 2004 Implementation**

- Next [Spring->Summer->Fall] Bundle
  - Replace GFDL radiation with GFS radiation
  - Improve shallow convection
  - Upgrade NOAH Land-Surface Model
  - Start using high resolution land use etc fields
  - Return 3DVAR analysis to using sfc temps over land
  - Begin use of mesonet surface obs, GPS IPW, boundary layer
     & RASS profiler data, Level 2.5 88D radial velocities
  - Begin assimilation of AIRS radiance data
  - Expand domain by 15%
  - Move model top to 2 mb during data assimilation

### Planned 15% Expansion in 2005

SOLID = PROPOSED EXPANDED ETA-12 DOMAIN ; DASHED = OPS ETA-12



### Proposed SREF Upgrades Later in FY04

- Improve lateral boundary conditions from medium range ensembles
- Improve breeding scaling factor
- Implement SREF at 0300 and 1500 UTC
- Improve resolution and/or increase number of members (WRF-NMM)
- Implement ensemble mean BUFR files
- Implement WRF post for RSM output
- Improved and new products